Wireless Sensor Network- Framework on Issues, Challenges, Threats and Safety Efforts

¹Sudhakar Avareddy, ²Dr. RajashreeBiradar

¹ Asst. Prof, Dept of CSE, BITM, Ballari. ² Prof, Dept of CSE, BITM, Ballari Corresponding Author: Sudhakar Avareddy

Abstract: Wireless sensor systems (WSNs) are broadly being utilized in numerous conditions and WSNs restriction is as yet a vital research territory due to the new limitation prerequisites for developing application spaces, for example, digital physical frameworks (DPF) and digital transportation frameworks (DTF). In this article, we audit diverse hub limitation methodologies, and call attention to the issues and difficulties of WSNs restriction in developing applications. Moreover, we give two agent applications (unmanned vehicle with WSNs route and DTF) to express the new snags for WSNs restriction. At long last, the primary issues and difficulties for enhancing WSNs restriction are laid out to some things up. In WSNs, correspondence happens with the assistance of spatially circulated, self-sufficient sensor hubs prepared to detect explicit data.

Keywords: Digital Transportation Frameworks (DTF), Digital Physical Frameworks (DPF), wireless sensor networks (WSNs);

Date of Submission: 26-12-2018

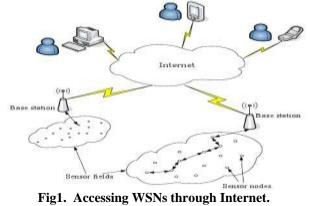
Date of acceptance: 11-01-2019

I. Introduction

At present, remote sensor systems have broadly been connected in numerous fields, for example, military needs, industry applications and ecological observing. For some applications, the limitation among sensor hubs is a key issue on the grounds that WSNs might be sent in blocked off landscapes or debacle help activities as shown in figure 1. [1]. In this way, the restriction is especially required keeping in mind the end goal to give position data to all hubs. What's more, digital physical frameworks (DPF), for example, digital transportation frameworks (DTF) identified with WSNs has entered another period of quick advancement lately, which drives new prerequisites for WSNs limitation [2-4].

As per distinctive standards and norms, there are numerous techniques to WSNs restriction [5]. For instance, the current restriction approaches around incorporate anchor-based, estimation-based, unified based, distributed-based, and jump based [6-7]. This paper, from the perspective of estimation-based systems and without range confinement, audits the ongoing advancement in this field. During the time spent WSNs restriction, a typical issue is the way to alleviate the non-line-of-locate (NLOL) mistake that happens much of the time. Accordingly, to demonstrate the restriction exactness, some related methodologies are proposed to decrease this blunder. For WSNs limitation, albeit vast quantities of exceptional accomplishments have been made in the previous decade, there are still some trying issues, for example, solid strength and continuous execution that need consideration. With the improvement of WSNs, unavoidable registering innovation, radio recurrence distinguishing proof (RRDP), arrange correspondence innovation, and dispersed continuous control hypothesis, DPF is turning into a reality. This framework includes a tight mix and coordination

between the framework's computational and physical components. In this way, the continuous execution for DPF is fundamental.



www.ijesi.org

The significant difficulties to be tended to in WSNs are inclusion and organization, versatility, nature of-benefit, estimate, computational power, vitality productivity and security [8-10]. Among these difficulties, security is a not trustworthy issue in remote sensor systems. The greater part of the dangers and assaults against security in remote systems are relatively like their wired partners while some are exacerbated with the consideration of remote network. Truth be told, remote systems are typically more powerless against different security dangers as the unguided transmission medium is more defenceless to security assaults than those of the guided transmission medium. The communicate idea of the remote correspondence is a basic contender for listening in. In this paper we present a fig.1 the applications and security issues identifying with Wireless Sensor Networks (WSNs).

II. Wsns Localization In Emerging Applications

The advances in remote correspondence innovations, alongside ongoing improvements in the implanted processing, astute frameworks, and distributed computing regions are empowering the plan, advancement, and execution of larger amount frameworks for DPF. In this framework, the speedy situating is essential for the developing applications

A. A Case of DPF: DTF

These days, vehicular specially appointed system utilizing a moving auto as hub in a system to make a portable system has turned into a reality. vehicular ad-hoc network VANET might be viewed for instance of WSNs applications. In this article, we propose DTF is an exceptional situation of DPF, and is a development of VANET by coordinating more smart and intuitive tasks. The outline of DTF adopts a multi-disciplinary strategy that joins digital innovations, transportation building and human elements, as appeared in Figure 2 [11-12]. The exploration point of DTF is to enhance street wellbeing and effectiveness utilizing digital advancements, for example, remote advances and conveyed constant control hypothesis.

At present, the research for DTF focuses on the following two aspects of DTF:

1) design and evaluate new DTF applications for improved traffic safety and traffic operations, and

2) design and develop an integrated traffic-driving-networking simulator.

Figure 2 shows an example of DTF applications for avoiding the intersection collision [13]. Once the intersection controller DTF the approaching hazard vehicle, it immediately broadcasts an intersection violation warning (IVW). On the other road, the first vehicle that is crossing the intersection slams the brakes causing hard braking warnings (HBW). Meanwhile, the second vehicle also slams the brakes. From sensing to execution, the process must be finished in a short span of time. Therefore, the efficiency of this example particularly depends on the real-time performance, and WSNs localization accuracy.

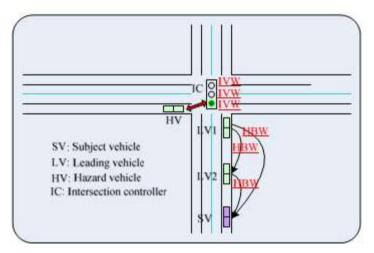


Fig 2. An example of DTF applications

B.Unmanned Vehicle with WSNs Navigation

With the development of WSNs, and embedded systems, among others, some new solutions can be applied to unmanned vehicles. A program that integrates intelligent road and unmanned vehicle in the form of DPF is implemented [14]. Figure 3 shows the unmanned vehicle with WSNs navigation.

The navigation is realized by computing the locations of the beacon nodes and mobile node. Via WSNs navigation, the unmanned vehicle can move anywhere on the flat surface. Assume that the unmanned vehicle moves from a starting point to an ending point. Before the experiment, the location information about the ending

point should be sent to the unmanned vehicle that DTF path planning to determine an optimizing trajectory. In the process of running, wireless sensor nodes belonging to the unmanned vehicle exchange real-time data with WSNs. This way, the use of dynamic programming achieves a rational trajectory. According to the current position of the unmanned vehicle, the wireless sensors for communications continually switch.

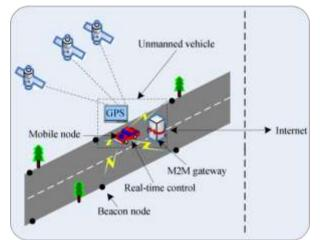


Fig 3. Unmanned vehicle with WSNs navigation

III. Issues And Challenges

There is significant sum inquire about exercises to enhance restriction in WSNs. However, there are likewise some intriguing open issues that need assist consideration [15-16].

A. Rising Issues and Challenges for WSNs Localization

In [17], a test stage for DPF, low-valued smart vehicle with WSNs route, is intended to test and check the proposed techniques and speculations. As the speed builds, the continuous execution should meet the prerequisites. Notwithstanding, numerous variables, for example, equipment stage and outline strategies, influence reaction speed. Besides, unmanned vehicles feature high wellbeing and unwavering quality, which is more thorough than different DPF. Subsequently, an inventive approach to ensure framework wellbeing ought to be set up. As of now, uses of unmanned vehicles with WSNs route are being directed through smaller than expected models, and little work is centered around their pragmatic usage. Similarly, the DTF applications (e. g., evading the crossing point impact) especially depend on the continuous reaction, and WSNs limitation exactness.

B. Consider Error Propagation for Interferometric Range Based Localization

Interferometric going procedure has been as of late proposed as a conceivable method to restrict sensor arranges as it gives exact estimations than other regular systems. Yet, recreation results show that blunder spread can be a conceivably huge issue in interferometric running. Keeping in mind the end goal to confine expansive systems utilizing interferometric running from a little arrangement of grapples, future limitation calculations need to figure out how as far as possible the blunder spread.

C. Powerful Algorithm for Mobile WSNs

As of late there has been a lot of research on utilizing versatility in sensor systems to aid the underlying sending of hubs. Versatile sensors are valuable in this condition since they can move to areas that meet detecting inclusion prerequisites. New confinement calculations should be created to suit these moving hubs. In this way, concocting a hearty restriction calculation for cutting edge portable sensor systems is an open issue in future.

D. Difficulties for Information Asymmetry

WSNs are frequently utilized for military applications like landmine identification, front line observation, or target following. In such exceptional operational situations, a foe can catch and trade off at least one sensor physically. The foe would now be able to mess with the sensor hub by infusing noxious code, compelling the hub to breakdown, separating the cryptographic data held by the hub to sidestep security obstacles like confirmation and check, etc. In a beacon-based restriction show, since sensor hubs are not fit for deciding their very own area, they have no chance to get of figuring out which signal hubs are being honest in giving exact area data. There could be malevolent reference point hubs that give false area data to sensor hubs convincing them to process inaccurate area.

E. Least Number of Anchor Localization

Stay based methodologies expects DTF of an arrangement of grapple hubs, with known areas. Thus, an ideal and hearty plan will be to have a base number of grapples in a district. Additionally, work is expected to locate the base number of areas where grapples must be set so the entire system can be restricted with a specific level of precision.

F. Confinement Algorithms in Three-Dimensional Space

WSNs are physical difficult to be conveyed into the zone of total plane with regards to certifiable applications. For a wide range of utilizations in WSNs precise area data is essential. In this way, a great limitation plans for precise restriction of sensors in three dimensional spaces can be a decent territory of future work.

IV. Assaults On Wireless Sensor Networks

coming up next are the sorts of assaults on remote sensor systems: -

- A. Common Attacks
- B. Denial of service(DOS) Attack
- C. Node bargain
- D. Impersonation Attack
- E. Protocol-particular Attack

A. Basic Attack

The main regular assault is listening in i.e.., an enemy can without much of a stretch recover profitable information from the transmitted parcels that are sent. The second basic assault is Message adjustment i.e.., the foe can capture the bundles and change them. The third normal assault is message replay ie.., the foe can retransmit the substance of the bundles at a later time.

B. DOS Attack

A DOS attack [18] on WSN may take a few structures. The first is hub joint effort, in which an arrangement of hubs act vindictively and keep communicate messages from achieving certain areas of the sensor systems. The second one is sticking assault, in which an assailant sticks the correspondence channel and maintains a strategic distance from any individual from the system in the influenced zone to send or get any bundle. The third one is fatigue of intensity, in which an aggressor more than once asks for bundles from sensors to exhaust their battery life.

C. Hub bargain Attack

A sensor hub is said to be endangered when an assailant picks up control or access to the sensor hub itself after it has been conveyed. Different complex assaults can be effectively propelled from traded off hubs, since the subverted hub is an undeniable individual from the sensor arrange.

D. Pantomime Attack

The most well-known assault that can be propelled utilizing a traded off hub is the pantomime assault, in which a noxious hub imitates a real hub and utilizations its character to mount a functioning assault, for example, Sybilor hub replication. In a Sybil assault, a solitary hub goes up against numerous personalities to swindle different hubs. Then again, the hub replication assault is the duplication of sensor hubs.

E. Convention Attack

The assaults against steering conventions in WSN are: Spoofed directing data defilement of the interior control data, for example, the directing tables, Selective sending particular sending of the parcels that navigate a malevolent hub relying upon a few criteria, Wormhole assault Creation of a wormhole that catches the data at one area and replays them in another area either unaltered or altered, Hello surge assault making of false control bundles amid the organization of the system.

V. Security Mechanisms For Countering Attacks On Wireless Sensor Networks

The following are the security components to counter the assaults on WSNs:

- 1. To counter normal assaults like listening in, message change, message replay assaults, solid encryption strategies and time stamps are to be utilized.
- 2. The components to anticipate DoS assaults incorporate instalment for system assets, pushback, solid confirmation and distinguishing proof of activity.

- 3. To counter Sybil assault legitimate confirmation is a key safeguard. A confided in key server or base station might be utilized to validate hubs to one another and bootstrap a mutual session key for encoded interchanges. This necessitates each hub share a mystery key with the key server. If a solitary system key is utilized, trade off of an any hub in the WSN would crush all verification.
- To counter HELLO surge assault, confirming the bi-directionality of the neighbourhood connects before 4. utilizing them is powerful if the assailant has indistinguishable gathering capacities from the sensor gadgets.
- To counter specific sending assault, using various disjoint directing ways and decent variety coding are 5. utilized.
- 6. For countering worm gap assault, geographic sending is an alter safe directing convention. Each message is sent separately, picking the following jump hub to be the neighbour nearest to a definitive goal. Such a plan would not support wormhole assault in the system, however it might adventitiously utilize it.

VI. Conclusion

Over the most recent couple of years, WSNs have been drawing in the critical intrigue, and will proceed for the years to come. Despite quick development, we are yet confronting new troubles and extreme difficulties. Likewise, we present two developing applications (unmanned vehicle with WSNs route, and digital transportation frameworks) to express the new difficulties for WSNs limitation. At long last, the issues and difficulties are quickly illustrated. Wireless Sensor Network (WSN) is a rising innovation that demonstrates extraordinary guarantee for different cutting-edge applications.

References

- [1]. I. F. Akyildizet al., "Wireless Sensor Networks: A Survey," Comp. Networks, vol. 38, no. 4, pp. 393-422, Mar. 2002.
- J. H. Shi, J. F. Wan, H. H Yan, and H. Suo, "A survey of cyber-physical systems," in Proc. of the Int. Conf. on Wireless [2]. Communications and Signal Processing, November 9-11, 2011.
- J. F. Wan, H. Suo, H. H. Yan, and J. Q. Liu, "A general test platform for cyber-physical systems: unmanned vehicle with wireless [3]. sensor network navigation," in Proc. of 2011 Int. Conf. on Advances in Engineering, December 17-18, 2011.
- [4]. H. H. Yan, J. F. Wan, and H. Suo, "Adaptive resource management for cyber-physical systems," in Proc. of 2011 Int. Conf. on Mechatronics and Applied Mechanics, HongKong, December, 2011
- A. Pal, "Localization algorithms in Wireless Sensor Networks: Current approaches and future challenges," Network Protocols and [5]. Algorithms, 2010, vol. 2, no. 1, pp. 45-74.
- G. Q. Mao, B. Fidan, et al., "Wireless sensor network localization techniques," Computer Networks, 2007 (51):2529-2553. [6].
- T. S. Rappaport, "Wireless communication," IEEE Press: Principles and Practice, 1996. [7].
- D. Niculescu, and B. Nath, "Ad hoc positioning systme (APS) using AoA," IEEE Infocom, New York: IEEE Press, 2003, 1734-[8]. 1743.
- [9]. http://en.wikipedia.org/wiki/Multilateration#Measuring_the_Time_Diffe rence_in_a_TDOA_System
- [10]. http://en.wikipedia.org/wiki/Time_of_arrival
- A. Boukerche, A. B. F. Olivera, et al., "Localization systems for wireless sensor networks," IEEE Wireless Communications, 2007, [11]. pp. 6-12.
- [12]. P. Bahl, and V. N. Padmanabhan, "Radar: An in-building RF-based user location and tracking system," In Proc. IEEE Infocom 2000, vol. 2, Tel Aviv, Israel, Mar. 2000, pp. 775-84.
- T. He, et al., "Range-free localization schemes for large scale sensor networks," MobiCom '03, ACM Press, 2003, pp. 81-95. [13].
- [14].
- Y. Shang, and W. Ruml, "Improved MDS-based localization," IEEE ICC '04, vol. 4, Mar. 2004, pp. 2640-51. D. J. Torrieri, "Statistical theory of passive location systems," IEEE Transactions on Aerospace and Electronic Systems, 1984: 183– [15]. 198
- [16]. M. Gavish, and A. J. Weiss, "Performance analysis of bearing-only target location algorithms," IEEE Transactions on Aerospace and Electronic Systems, 1992, 28 (3): 817-828.
- R.G. Staneld, "Statistical theory of DF nding," Journal of IEE, 1947, 94 (5): 762-770. [17]
- [18]. C. J. Ancker, "Airborne direction nding - theory of navigation errors," IRE Transactions on Aeronautical and Navigational Electronics, 1958, pp. 199-210.

Sudhakar Avareddy" Wireless Sensor Network- Framework on Issues, Challenges, Threats and Safety Efforts" International Journal of Engineering Science Invention (IJESI), vol. 08, no. 01, 2019, pp 55-59